DEPARTMENT OF MISSOURI

SONS OF UNION VETERANS OF THE CIVIL WAR G.A.R. POST PROJECT FORM

A STATE OF THE STA

- Thank You

PLEASE:

Print Form

- Type or print, using a ballpoint pen, when filling out this form. Legibility is critical.
- Do not guess at the information. An answer of "Unknown" is more helpful.
- Include a photograph of each viewable side and label it with name & direction of view.

Post Information Post Name D.N. Keeler Post Number | 152 State MO City/Town | Melroses (Allenton) County St. Louis County Brief History of the G.A.R. Post (use separate document if necessary): Pond, MO. Record copies with Mark Trout, Missouri Civil War Museum Info Filed Pre-2005. **Meeting Facility** Type of Building: Stand-Alone Shared-Use Structure Still Exist? ● Yes ○ No ○ Unknown **Identify Specific Location:** Held at the Kreienkamp Store. GAR Marker on Original Building Still Exists **Description of Records** Do the Records Exist? The Records are: Originals Copies What are the conditions of the records? What do the records consist of? **Location of Records** Repository Name City/Town County State Zip Additional Information: **Submitter Information** Submit Date 1/20/2012 Name Walt Busch Camp Name US Grant Camp # |68 City/Town | Arcadia State MO Zip 63670 Email wbusch@hotmail.com

Submit to Current G.A.R. Post Records Officer Listed @ http://www.suvcwmo.org/garposts.php

Submit by Email



OMB No. 10024-0018

United States Department of the Interior National Park Service

National Register of Historic Places Registration Form

1. Name of Property		
historic name Kreienkamp Store		
other names/site number N/A		
2. Location		
street & number 19160 Melrose Road		[N/A] not for publication
city or town Wildwood		[N/A]vicinity
state Missouri code MO county St. Le	ouis code 189	_ zip code_63038
3. State/Federal Agency Certification		
As the designated authority under the National Historic Preser [X] nomination [] request for determination of eligibility meets National Register of Historic Places and meets the procedural opinion, the property [X] meets [] does not meet the National significant [] nationally [] statewide [X] locally. (See continuation sheet for additional comments [].) Signature of certifying official/Title Claire F. Black Missouri Department of Natural Resources State or Federal agency and bureau In my opinion, the property [] meets [] does not meet the Nat (See continuation sheet for additional comments [].)	well/Deputy SHPO Da	5 Murch 2000
State or Federal agency and bureau		
4. National Park Service Certification	·····	
	Cianatura of the Manner	Data
I hereby certify that the property is:	Signature of the Keeper	Date
[] entered in the National Register See continuation sheet [].		
[] determined eligible for the National Register		
See continuation sheet [].		
See continuation sheet []. [] determined eligible for the National Register See continuation sheet []. [] determined not eligible for the National Register. [] removed from the National Register [] other explain		
National Register		
[] other, explain See continuation sheet [].		

5.Classification				
Ownership of Property Category of Prope		Number of F Contributing	Resources within Property Noncontributing	
[X] private [] public-local [] public-State	[X] building(s) [] district [] site	1	0	buildings
[] public-Federal	[] structure [] object	0	0	sites
	(1)	0	0	structures
		0	0	objects
		1	0	Total
Name of related multiple property listing.		Number of cor previously list Register.		
	-	0		
6. Function or Use		Current Function		
Historic Function COMMERCE/TRADE: depa SOCIAL: meeting hall GOVERNMENT: post office		DOMESTIC: single		
OTHER: stage coach stop				
DOMESTIC: single dwelling				
7. Description				
Architectural Classification	on .	Materials foundation_Stone		
Other: General store		wallsWood_		
		roof Asphalt other		

8.Statement of Significance	
Applicable National Register Criteria	Areas of Significance COMMERCE
[X] A Property is associated with events that have made a significant contribution to the broad patterns of our history	ARCHITECTURE
[]B Property is associated with the lives of persons significant in our past.	
[X] C Property embodies the distinctive characteristics of a type, period, or method of construction or represents the work of a master, or possesses high artistic values, or represents a significant and distinguishable entity whose components lack individual distinction.	Periods of Significance 1860-1950
[] D Property has yielded, or is likely to yield, information important in prehistory or history.	Significant Dates N/A
Criteria Considerations	
Property is:	Significant Person(s)
[] A owned by a religious institution or used for religious purposes.	N/A
[] B removed from its original location.	Cultural Affiliation N/A
[] C a birthplace or grave.	
[]D a cemetery.	Architect/Builder
[] E a reconstructed building, object, or structure.	UNKNOWN
[]F a commemorative property.	
[] G less than 50 years of age or achieved significance within the past 50 years.	
Narrative Statement of Significance (Explain the significance of the property on one or more continu	ation sheets.)
9. Major Bibliographic References	
Bibliography (Cite the books, articles and other sources used in preparing thi	is form on one or more continuation sheets.)
Previous documentation on file (NPS):	Primary location of additional data:
preliminary determination of individual listing (36 CFR 67) has been requested	[X] State Historic Preservation Office
[] previously listed in the National Register	[] Other State Agency
[] previously determined eligible by the National Register	[] Federal Agency
[] designated a National Historic Landmark	[] Local Government
[] recorded by Historic American Buildings Survey	[] University
#	[X] Other:
[] recorded by Historic American Engineering Record	Name of repository: St. Louis Co. Dept. of Parks and Recreation

10.Geogr	aphical Data	·			
Acreage of	of Property le	ss than one acre			
UTM Refe					
A. Zone 15	Easting 698560	Northing 4271540	B. Zone	Easting	Northing
C. Zone	Easting	Northing	D. Zone	Easting	Northing
			[] See co	ntinuation s	sheet
Verbal Bo (Describe the	oundary Desc boundaries of th	ription e property on a continu	uation sheet.)		
(Explain why		vere selected on a cont	inuation sheet.)		
11. Form	Prepared By				
name/title	see continua	tion sheet			***************************************
organizati	on			date	
street & no	umber			telephor	ne
city or tow	n		state	zip code	
Submit the	al Documenta e following iter tion Sheets	ns with the comple	eted form:		
Maps					
A USG	S map (7.5 or 15	minute series) indicatin	g the property's location.		
A Sketo	ch map for histori	c districts and propertie	es having large acreage or nu	merous resou	rces.
Photogra	phs				
Repres	entative black an	d white photographs	of the property.		
Additiona (Check		or FPO for any additions	al items)		
Property (Complete th	Owner nis item at the req	uest of SHPO or FPO.)			
name <u>Jan</u>	nes F. and G.	Lynne Martin			
street & n	umber <u>19160</u>	Melrose Road		telephor	ne_636/458-3306
city or tow	n Wildwood		state Missouri	zip code	63038

OMB Approval No. 1024-0018

United States Department of the Interior National Park Service

National Register of Historic Places Continuation Sheet

Section 7 Page 1

Krelenkamp Store St. Louis County, Missouri

Summary: The Kreienkamp Store, 19160 Melrose Road, Wildwood, Missouri is a frame, two-story, T-shaped, cross-gabled building. Stylistically, the building mainly displays modest Greek Revival influences. Built in circa 1860, the original front gabled portion was expanded to its present configuration with the addition of a frame two-story residential wing between 1897 and 1915. The symmetrical main block features a two-story porch with delicate turned supports flanked, on the first floor, by display windows with panel aprons. The five-bay wing is the same height as the store portion and its gable end has similar cornice returns. In the rear, a two-story porch with truncated corners and turned supports serves both the wing and main block. Because the entire building is in excellent condition and closely resembles its circa 1915 (or earlier) appearance as indicated by historic photographs, integrity of location, design, setting, materials, workmanship, feeling and association is retained.

Elaboration: The Kreienkamp Store faces northeast from its hilltop location three miles south of the Missouri River and 33 miles west of St. Louis, in west St. Louis County. The area is predominantly rural and the terrain is scenic, with wooded hills. The land is flat along Melrose Road but slopes significantly behind the building. The 20'x 36' main block sits adjacent to the site of a circa 1855-56 one-story log building, long removed, which also served the Melrose area as an early general store and post office. The circa 1860 main block rests on log joists with hewn tops and a stone foundation. Historic photographs indicate that the original log store, to which a half-story was added in 1880, was adjacent to the west side of the main block but a few feet farther north than the present 22' x 44' wing. This wing was constructed between circa 1897 and 1915. Several feet west of the wing's gable end is the ruin of a concrete ice house and, just beyond the south boundary, a transverse frame barn, a chicken house, a smokehouse/wash house, and a cistern with a pump. While these properties date from the turn of the century, they did not contribute significantly to the operation of the store and consequently are not included.

The main block (the store portion) shows a modest Greek Revival influence. Greek Revival is suggested by the front-gabled form with cornice returns, and by pedimented door and window openings. The ridge of the residential wing is the same height as the ridge of the main block. The wing extends westward parallel to Melrose Road and its gable end has cornice returns similar to those in the main block. The two balloon-frame sections are sheathed in their original white-painted wood siding. Full-length oak corner posts (4" x 6") are doweled to pine braces let in to full-length and in some cases mortised studs. A three-foot vertical board fence, painted white, located between the road and the Kreienkamp Store, is a recent addition.

In the primary (north) façade, a 3/3 window which slides horizontally is centered in the gable of the main block. On the first floor, large display windows with paneled aprons flank the double-leaf entrance. Photos indicate that these fixed windows replaced original double-hung 6/6 units with shutters sometime between 1897 and 1915, the timeframe during which the present wing was constructed. More than anything else, since signage apparently was minimal or nonexistent, the display windows announced that

OMB Approval No. 1024-0018

United States Department of the Interior National Park Service

National Register of Historic Places Continuation Sheet

Section 7 Page 2

Kreienkamp Store St. Louis County, Missouri

the building was a store as well as a residence. Double screen doors lie flush with the storefront wall and lead to inset double storm doors. Original transom doors were replaced with full-height doors, apparently in the 1890s. The original doors are intact in a barn on the property, along with some original wood shutters.

The two-story porch extends across the central third of the storefront. Four turned posts provide support at each level. The floor is concrete, a circa 1915 or earlier replacement of the original wood deck. Pivoting, two-piece, square metal bases support the lower posts. A hipped, asphalt-shingled porch roof is attached just below the gable window. The balcony is enclosed by an ornate scrollwork balustrade and can be accessed from the second story by a single door. Historic photographs indicate that the porch roof and turned posts were added between 1890 and 1897. Original porch supports (at the same location as the present posts) apparently were square with chamfered edges. The storefront's symmetrical design is completed by double-hung 6/6 windows flanking the balcony. A removable privacy balustrade is currently in place on the first floor porch to prevent public access to the front doors.

A seven foot section of the store's west wall extends from the storefront to the residential addition. A 6/6 window with a pedimented head is at the second floor level near the juncture of the two sections. A first floor window was located directly below the existing window, but was removed and siding pieced in over the opening sometime after 1915.

The east wall of the store retains its original fenestration consisting of one 6/6 window on the first floor and two 6/6 windows on the second, all pedimented. The first floor window had been concealed for several years by a small nonhistoric addition over stone steps to the basement. The addition was removed in 1996 and the window was rebuilt to its original appearance. The cellar bulkhead was reconstructed and covered with a hinged wooden door as depicted in an 1897 photograph.

The south (rear) façade of the building is equipped with a two-story porch with beveled or truncated corners. The porch extends across the western half of the store's south wall and continues across the eastern quarter of the wing. Rebuilt in 1993, this porch has turned supports similar to those on the main porch. The original rear porch was one-story, apparently, and was badly deteriorated. The historic turned posts were used on the first floor of the present porch, and the current design also incorporates the beveled-corner plan of the original porch. Wooden steps provide the only access to the second floor of the porch. While the addition of an upstairs floor to the rear porch may not be authentic (there are no historic views of the south elevation), it is an appropriate type and design and this façade is not easily viewed because of the terrain.

A single-leaf entrance is centered in the south wall of the store portion. A double-hung 6/6 window is east of the doorway. Upstairs, two double-hung 6/6 windows are on the second story and a louvered window is in the gable.

OMB Approval No. 1024-0018

United States Department of the Interior National Park Service

National Register of Historic Places Continuation Sheet

Section 7 Page 3

Kreienkamp Store St. Louis County, Missouri

The south end of the main block extends approximately seven feet beyond the south wall of the residential addition.

The 22' x 44' residential wing is centered on the west wall of the store. On the front (north) façade of the wing, concrete steps lead to transomed single-leaf entrances at the east and west ends. The two-light transoms and an oval window in the easternmost entrance door are the most elaborate features of this facade. Three double-hung 2/2 windows with flat heads are evenly spaced between the two exterior doors on the first story. On the second story, four double-hung 2/2 windows are aligned above the easternmost door and each of the three windows.

The rear (south) elevation of the wing retains most of its original fenestration including two transomed single-leaf entrances immediately west of the main block. West of the entrances are three double-hung 2/2 windows and a small double-hung 1/1 window. Four double-hung 2/2 windows on the second floor are directly opposite similar windows in the north wall. Except for the second upstairs window from the west, the second floor windows are also aligned above a first floor door or window opening. The small first floor window is probably nonoriginal. The south elevation of the wing includes the western half of the back porch.

On the west façade of the wing, the quarried rock foundation is exposed about four feet above grade where the ground slopes downhill. Upstairs, the facade is pierced by two evenly spaced double-hung 2/2 windows. The plain boxed cornice wraps into the gable. A wooden hatch door in the foundation provides access to the addition's crawlspace.

The original shake roof was replaced long ago with a metal roof over the store portion and asphalt shingles over the residential addition. A new "architectural shake" asphalt shingle roof was installed over the entire structure in 1994. The original heat source for the store portion appears to have been a wood or coal stove. Two chimneys added since circa 1915 have been removed.

The store interior, which consists of one large room on the first floor, retains many original features. The nine foot ceilings are covered with decorative pressed metal. Plaster in the upper two-thirds of the walls has been replaced with drywall. The lower portion of the walls consists of tongue-and-groove wainscoting. Six original "schoolhouse" style enclosed-globe light fixtures with drawn metal bases still hang from the ceiling. Worn flooring has been replaced in several patches over the past century. Throughout the building, original doors are either four-panel units or are hand-framed from tongue-and-groove boards with cross-bracing. At some point, a stairway to the family living quarters on the second floor was removed from the southwest corner. The outline of where the stairway was attached to the tongue-and-groove boards is still plainly visible. Floor plans (Figures 1 and 2) indicate original as well as current uses of the interior space.

OMB Approval No. 1024-0018

United States Department of the Interior National Park Service

National Register of Historic Places Continuation Sheet

Section 7 Page 4

Kreienkamp Store St. Louis County, Missouri

Closely arranged original shelves still line the east wall and half of the west wall, complete with metal trim to hold preprinted price tags. A metal-lined storage closet has been converted into a display cabinet. The store's 20-foot sales counter, paneled like the aprons below the front display windows, has been shortened and moved into the addition where it serves as a kitchen island.

Upstairs above the store, the interior walls of tongue-and-groove boards are protected by chair rail moldings. Windows and doorways on the second floor have heavier built-up trim that provided a natural stop for the plastered walls. Walls in the south upstairs room have been wood-grained with mustard paint. The second floor contains a bedroom, storage areas and a study. A stairway at the south end of the second floor leads to a 10' x 36' bedroom/children's room in the attic.

In the residential wing, the first floor has a nine-foot ceiling while the second floor which served as a meeting hall has a vaulted 10-foot ceiling. Walls and ceilings are covered with beaded pine tongue-and-groove boards and the flooring is hardwood. Door and window enframements in the wing have a grooved architrave pattern with bullseye corner blocks. A hall stairway along the east wall provides access to both the living quarters over the store and the former meeting hall. A second stairway on the west end of the addition provided direct access to the meeting hall. The first floor space is divided into kitchen, bedroom, storage and bath areas. The hallway is accessed from front and rear entrances. The westernmost front entrance opens onto the west stairway. A second back entrance leads to the kitchen.

Since 1918, the second floor of the wing has been divided into three large rooms currently used as a parlor and two bedrooms, plus a bathroom.

The basement has a nine-foot ceiling and a dirt floor. Its dry-stacked stone walls are approximately two feet thick. The walls have been plastered to reduce the infiltration of ground water. Each of the one-foot diameter log joists that support the store is approximately 20 feet long. Between the joists, an insulation layer of straw and mud rests on a bed of oak split-shake supports that are attached to the log joists (see Figure 3).

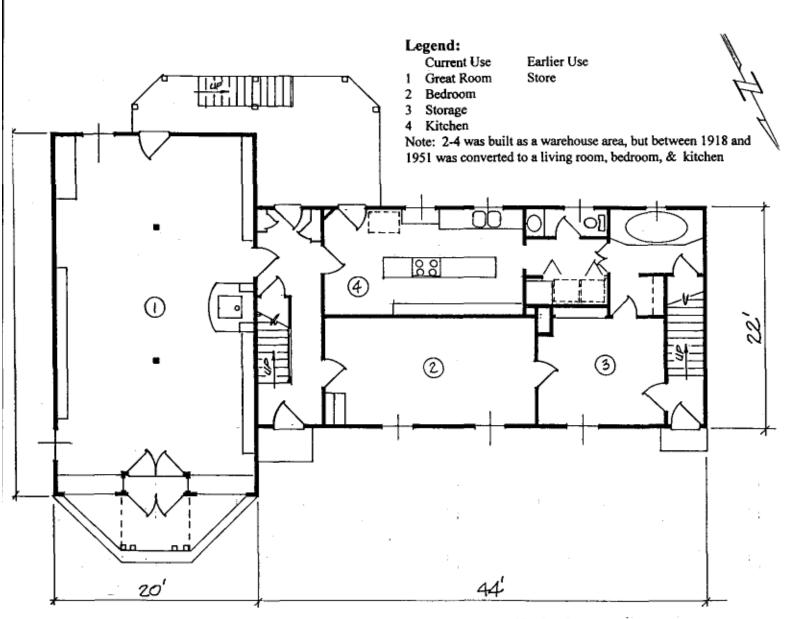
Nearby are a transverse frame barn, a poultry house, a smokehouse/wash house, the ruin of a collapsed concrete ice house, and a cistern with a pump. The ice house ruin is northwest of the Kreienkamp Store, while the barn and poultry house are south. The barn and poultry house are gable-roofed buildings sided with vertical boards.

ational Register of Historic Places ontinuation Sheet

ection 7 Page 5

Kreienkamp Store St. Louis County, Missouri

Figure 1: First Floor Plan



Kreienkamp Store First Floor Plan

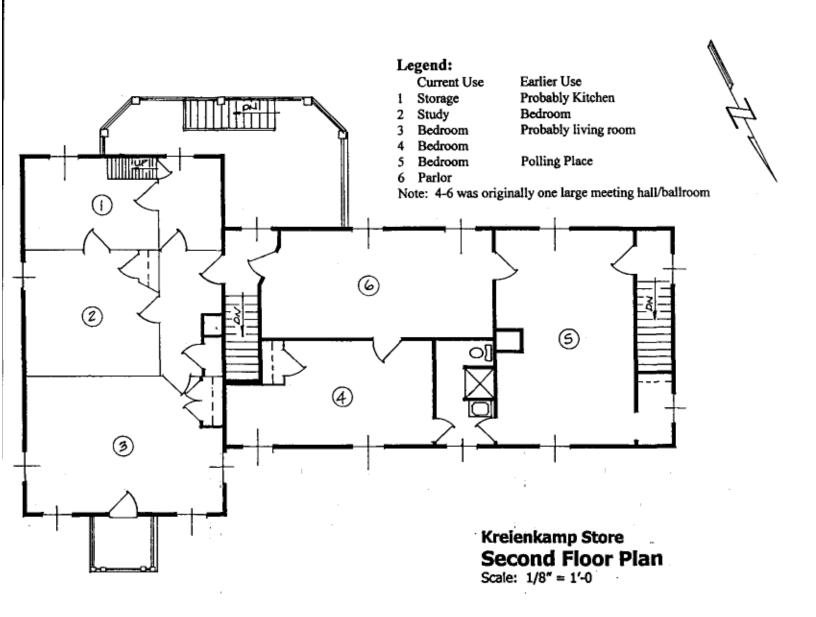
Scale: 1/8" = 1'-0

National Register of Historic Places Continuation Sheet

Section 7 Page 6

Kreienkamp Store St. Louis County, Missouri

Figure 2: Second Floor Plan

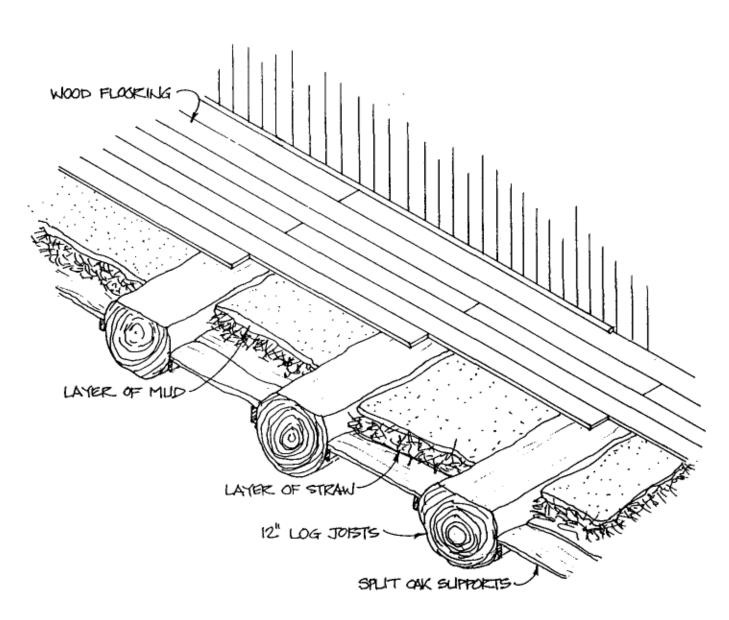


National Register of Historic Places Continuation Sheet

Section 7 Page 7

Kreienkamp Store St. Louis County, Missouri

Figure 3: Store Floor Section



SECTION THROUGH STORE FLOOR (NO SCALE)

OMB Approval No. 1024-0018

United States Department of the Interior National Park Service

National Register of Historic Places Continuation Sheet

Section 8 Page 8

Kreienkamp Store St. Louis County, Missouri

Summary: The Kreienkamp Store, 19160 Melrose Road, Wildwood, Missouri, is eligible for listing in the National Register of Historic Places under Criteria A and C, with significance in the areas of Commerce and Architecture. Like many country stores, the Kreienkamp Store influenced local settlement and contributed to the development of an emerging rural community, in this case Melrose. In various forms, the Kreienkamp Store was central to the trading of goods and commodities in western St. Louis County from circa 1860 until 1978, and for many years served as a post office and stagecoach stop. Actually, the Kreienkamp Store was a continuation of an even older general store and post office constructed of logs on an adjacent site in 1855-56. Architecturally, the Kreienkamp Store is a wellpreserved representative of a 19th century Southern country store as described by Lewis E. Atherton. The Kreienkamp Store follows Atherton's typology in that it evolved over time to fit the needs of the owners and changes in marketing/display methods. The present form of the store and its addition was achieved at some point between 1897 and 1915. The store is also a good local example of a vernacular building with modest Greek Revival influences as suggested by the front-gabled form of the main block with its pedimented door and window openings. Finally, the Kreienkamp Store is the best and least altered vintage general store in St. Louis County, as determined by historic architectural surveys conducted by the St. Louis County Department of Parks and Recreation in 1988-89.2 The period of significance, 1860 through 1950, begins with the first use of the main block portion as a general store and ends with the arbitrary 50-year cutoff date for National Register properties.

Elaboration/The Development of Melrose: The Kreienkamp Store was built to serve central Melrose, a development platted and recorded in 1852 by Charles H. Haven, a St. Louis lawyer. Melrose had a curvilinear street pattern (undoubtedly influenced by the terrain) reminiscent of Frederick Law Olmsted's Riverside, Illinois, but 15 years earlier. Haven's ambitious layout included six public parks, special setbacks on some streets, and other amenities. Some streets were reserved to be private places. Haven built his own home, called Woodlawn, in Melrose, and worked hard to attract other buyers, but few improvements were ever made. A three-story frame seminary for young ladies was constructed, but that institution succumbed during the Civil War although the building survived in other uses until after 1915. The deeds that Haven issued to property owners stated that the owner had to build a dwelling and construct a fence on the property within one year, or the property reverted back to the developer. ³

According to one account, Haven "promoted the area like a present day subdivision developer. He brought train loads of St. Louisans out to the end of the tracks, Glencoe station, where they were met by a

Lewis G. Atherton, The Southern Country Store, 1800-1860 (New York: Greenwood Press, 1968 reprint), p.65.

² The surveys were funded by Historic Preservation Fund grants administered by the Historic Preservation Program of the Missouri Department of Natural Resources.

Information about the development of Melrose is from various sources including J. Thomas Scharf, <u>History of St. Louis City and County from the Earliest Period to the Present Day</u> (Philadelphia: Louis H. Everts, 1883), p.1926; William L. Thomas, <u>History of Saint Louis County</u>, <u>Missouri</u> (St. Louis: St. Louis: The S. J. Clarke Publishing Co., 1911, Vol. II), pp. 311-312; and <u>The Watchman Advocate History of St. Louis County</u> (Clayton, Missouri: Watchman Advocate, 1919), pp. 89, 106.

National Register of Historic Places Continuation Sheet

Section 8 Page 9

Kreienkamp Store St. Louis County, Missouri

brass band, and taken to Melrose by horse and carriage. Lots...were sold by auction, and persons who purchased lots were required to fence them immediately to 'enhance the beauty' of the area."

The first post office was opened at Melrose in 1858.⁵ In 1859, Haven's Melrose holdings were reorganized into a corporation known as the St. Louis Vine & Fruitgrowers Association; prominent investors included the Czar of Russia's son. Part of the wine cellar for that project is intact and is located on property near the Kreienkamp Store. Land speculators Christy & Woods bought property in the area and planned a rail line from the Meramec River at Glencoe to the Missouri River at St. Albans, but the project was abandoned when the Pacific Railroad was routed through Gray Summit eight miles to the west. Haven apparently lost much of his property during the Civil War, while the lack of a local railroad probably sealed the demise of Melrose as a planned community.⁶ In 1879 the holdings of the St. Louis Vine & Fruitgrowers corporation were sold at a tax sale to John and Mary Wildberger.⁷ An 1876 atlas indicates those parcels in central Melrose that were purchased and improved, and not included in the tax sale. In 1885 Melrose, then encompassing approximately 110 acres, was purchased by a local farmer and Civil War veteran, C. Julius Hardt.⁸ Hardt moved into Woodlawn, the former home of community developer Charles Haven.⁹

In 1995 Melrose, along with a number of other small communities distributed over approximately 69 square miles of western St. Louis County, was incorporated into the city of Wildwood.

Elaboration/Commerce: The Kreienkamp Store is locally significant in the area of Commerce because of its long history (more than a century) as a general store in the planned community of Melrose. Although Melrose presumably failed as an urban community because of its relative isolation, this isolation strengthened the store's importance within the surrounding rural community. Because it also housed the Melrose post office and was a stagecoach stop, the Kreienkamp Store provided the area's primary linkage with the outside world. The store's relatively large size accommodated both commercial and social functions, enabling it to fulfill important community needs over a period of several decades in both the 19th and 20th centuries.

As James M. Mayo noted in The American Grocery Store: The Business Evolution of an Architectural

⁴ "Rollin' Along," Ellisville Community Press, July 17, 1968.

⁵ Robert G. Schulte, <u>Missouri Post Offices</u>, 1804-1981, 1982.

⁶ Sophie Kreienkamp, personal interview by Lynne Martin, September 18, 1988. Sophie Kreienkamp, interviewed at age 96, was the daughter of John Bartold, a lifelong resident of the Melrose area who told her about the log store and described where it stood. Sophie Kreienkamp was married to a nephew of Herman Kreienkamp.

Deed recorded in St. Louis County Records Book 8, p.164.

⁸ Deed recorded in St. Louis County Records Book 28, p.244.

⁹ Elinore Eatherton, personal interview by Lynne Martin, April 12, 1997. Elinore Eatherton is C. Julius Hardt's granddaughter.

National Register of Historic Places Continuation Sheet

Section 8 Page 10

Krelenkamp Store St. Louis County, Missouri

Space, "In the settlement and frontier expansion of the United States, the country store was both a commercial outlet and the local community center as it was in more settled areas in the East. Receiving mail was a settler's contact with the outside world, and the trip to visit the post office and to go shopping was the community world. It was a time to hear local gossip and to sustain friendships.....Beyond its established commercial functions, the store was a communication center."

After Haven, the next owner of the property on which the Kreienkamp Store stands was Samuel Sides, a St. Louis confectionery owner who in 1854 purchased several lots in the development for \$150. Sides apparently constructed the original store, which was a one-story log building like most early American country stores, as well as the front-gabled portion of the present building. Sides lived in St. Louis according to census and city directory records, and appears to have rented out the store. Most of the lots purchased by Sides reverted back to Haven, but Sides retained Lots 14 and 15 on De Soto Avenue (known today as Ossenfort Road) on which the Kreienkamp Store was constructed. De Soto Avenue was likened on the Melrose plat map to Lucas Place, an affluent private street in St. Louis. In about 1860, a two-story frame building was built directly east of, and attached to, the original one-story log store. It is this 20' x 36' building, with living quarters upstairs, that survives as the front-gabled portion of the present Kreienkamp Store. It

In the spring of 1874, Sides sold Lots 14 and 15 to Philip Walter and his wife Mary Elizabeth (Kreienkamp) Walter for \$175.¹³ Philip Walter was the postmaster at Melrose from 1870-1872, at which time Lydia Bischoff became postmaster. One month later the Walters sold the two lots, at a profit of \$1,925, to Mary's brother, Herman Kreienkamp.¹⁴ During a period of ownership that spanned several decades, Herman Kreienkamp sold the store, repurchased it, rented it out, and eventually made it his long-time home. Kreienkamp's ownership is documented by tax receipts from 1877 to 1936.

Born in 1847, Herman Kreienkamp was a son of Jobst Kreienkamp (1817-1882) who migrated from Germany to Missouri in 1844. The Kreienkamps settled in Franklin County and later expanded their farm into adjacent St. Louis County. Herman Kreienkamp's first participation in the development of Melrose apparently involved the planting of grape arbors and fruit trees in the local orchard, not far from the Kreienkamp Store, at about the age of 15. 15

Kreienkamp's involvement in the store's operation varied during the early years. He ran the store for at

¹⁰ James M. Mayo, <u>The American Grocery Store</u> (Westport, Connecticut: Greenwood Press, 1993), p.59.

¹¹ Deed recorded in St. Louis City Records Book Y6, p.475.

¹² Sophie Kreienkamp, op cit. Also noted in Ellisville Community Press, op cit.

¹³ Deed recorded in St. Louis City Records Book 496, p.487, and Book 498, p.48.

¹⁴ Deed recorded in St. Louis City Records Book 491, p.408, and Book 500, p.261.

^{15 &}quot;Rollin' Along," Ellisville Community Press, July 17, 1968.

National Register of Historic Places Continuation Sheet

Section 8 Page 11

Kreienkamp Store St. Louis County, Missouri

least two years in the early 1870s before selling it to Lydia Bischoff and Carolina Hagemeier. ¹⁶ He repurchased it from Lydia and Fritz Bischoff three years later. ¹⁷ Kreienkamp, who also farmed, proceeded to rent out the store to various proprietors including Louis Wachter, Emil Hardt, and Franklin Gaebler. ¹⁸ In 1877 Kreienkamp married Mina Caesar, a student at the local Melrose Boarding School, but apparently the couple lived somewhere other than above the store during the early period of their marriage. The store probably became known as the Kreienkamp Store in the 1870s but its earlier name or names (possibly the Melrose Store or Sides' Store) has not been determined.

In 1883, Scharf's <u>History of St. Louis and St. Louis County</u> described the Kreienkamp Store as a "handsome new frame building" occupied by one "Louis Wackher, Postmaster." U.S. postal records indicate that the Kreienkamp Store housed an official postmaster and the Melrose Post Office from 1858 to 1904.²⁰ The store served as a drop site for mail for many years afterward.

The "new frame building" mentioned by Scharf was apparently a half-story addition and new siding on the original one-story log structure, depicted in a circa 1890 photograph at the approximate location of the present wing. This second floor addition provided a meeting place for Grand Army of the Republic Post 152 that organized at Melrose in 1882. Members of Post 152 met at the Kreienkamp Store until at least 1918 when the group disbanded, leaving behind numerous flags, swords, bayonets and other possessions. The large upstairs meeting area was also used as a dance hall for the community. Serving as a public meeting place for so long, Kreienkamp's percentage of non-store area was much greater than that of most other general stores. Perhaps because of its rural location and infrequent delivery schedules, Kreienkamp's also had a relatively large area set aside specifically for use as a warehouse.

During Emil Hardt's period as store operator, the Kreienkamp Store was listed in the 1889-90 edition of the <u>Missouri State Gazetteer</u> as a stagecoach stop 33 miles west of downtown St. Louis. Hardt, a son of C. Julius Hardt, the farmer and Civil War veteran who purchased 110 acres of the Melrose development in 1885, rented the store from Herman Kreienkamp for several years beginning in 1886.²²

¹⁶ Deed recorded in St. Louis City Records Book 512, p.512.

¹⁷ Deed recorded in St.Louis County Records Book 8, p.579.

¹⁸ Missouri State Gazetteer, 1876-77, 1881, 1883-84, 1885-86, 1889-90.

Louis J. Scharf, History of St. Louis City and County from the Earliest Period to the Present Day (Philadelphia: Louis H. Everts & Co., 1883), p.1926. Curiously, although mentioned in both Scharf and the Missouri State Gazetteer as the Melrose postmaster, Louis Wachter was never listed as postmaster in the U.S. Postal Records. The postmaster of record for Melrose from 1872-1886 was Lydia Bischoff, although various issues of the St. Louis city directory indicate that she maintained her residence in St. Louis.

Postal records for Melrose are on file at the National Archive Records Center, Kansas City, Missouri.

Dorothy Mae (Brommelsick) Rankin, interviewed by Lynne Martin, August 18, 1991. Ms. Rankin is a granddaughter of Herman Kreienkamp. Those war relics were sold at auction in September 1987.

Watchman Advocate History of St. Louis County (Clayton, Missouri: Watchman Advocate Publishing Co.), 1989.

OMB Approval No. 1024-0018

United States Department of the Interior National Park Service

National Register of Historic Places Continuation Sheet

Section 8 Page 12

Kreienkamp Store St. Louis County, Missouri

Due to the ultimate failure of Melrose and the subsequent tax sale, the property descriptions used for the few pieces not included in that sale apparently were in question. In 1896 Herman Kreienkamp filed a quit claim deed on Lots 14 and 15 at Melrose, then bought nine acres that included Lots 14 and 15 from Julius Hardt.²³ Soon after this, Kreienkamp moved his family into the store and proceeded to become Melrose's leading merchant.

The building's present appearance was achieved between 1897 and 1915. During this period, the building's traditional storefront with a central entrance flanked by display windows was created. In the process, a transom above the main entrance was removed and the front doors were replaced with taller doors. Square, beveled porch supports were replaced with the present turned supports, the porch roof was added, and a new balustrade was installed on the balcony. This reduced the building's Greekness while facilitating its effectiveness as a market. Also during this period, the original log store and the meeting hall for the G.A.R. was completely rebuilt. The new wing continued to serve as a meeting hall until Otto Jobst Kreienkamp, Herman Kreienkamp's son, divided part of the second floor into living quarters for his parents around 1918. The westernmost portion of the first floor continued to be used as a warehouse until 1950. The westernmost portion of the second floor continued to be used as a polling place for the west half of Meramec Township into the 1960s until newly-introduced polling machines could not be carried up the narrow stairway.²⁴

While the store's original builder is unknown, Walter Schlemper, a local carpenter and furniture maker who married Herman Kreienkamp's sister Emma, apparently did much of the remodeling for Kreienkamp in the late 1890s or early 1900s. Schlemper signed his work by writing his name on the inside of a wall on the second floor of the residential addition.²⁵

In 1918 Herman Kreienkamp retired and turned the business over to his son, Otto, with the stipulation that the young man take care of his mother. Herman Kreienkamp died in 1924, and his wife Mina passed away in 1937. After Otto Kreienkamp died in 1951, Otto's wife Elizabeth continued as the owner and the store was operated by their children, Ralph Otto and Mae Elizabeth Kreienkamp. The importance of the store diminished greatly in the late 1940s when a new "St. Albans Road" (Highway T) diverted traffic from Melrose Road, but the Kreienkamp children nonetheless operated the store until they retired in 1978.²⁶

The Kreienkamp Store's commercial success can also be evaluated by the number and variety of goods sold and traded, and transactions with other businesses in the St. Louis area. In regions of scattered

²³ St. Louis County Record Book 88, p.236.

²⁴ Ralph Kreienkamp, interviewed by Lynne Martin, June 3, 1992. Ralph Kreienkamp is the son of Otto Kreienkamp.

²⁵ Schlemper's name was discovered when a bathroom was remodeled in 1988.

²⁶ Dorothy Mae Rankin, op cit.

National Register of Historic Places Continuation Sheet

Section 8 Page 13

Kreienkamp Store St. Louis County, Missouri

population or low purchasing power, storekeepers had to carry a general range of merchandise as partial compensation for the limited extent of the market.²⁷ Throughout the store's history, there appear to have been numerous connections with mercantile operators and businessmen in the City of St. Louis. As noted by Atherton in The Southern Country Store, 1800-1860, this typical relationship was mutually advantageous. The more rural location could act as a gathering and shipping point for raw goods, livestock and produce, while the "city store" could provide quick access to manufactured and finished goods. In some cases the associated city stores provided credit and acted as wholesalers to the rural outlets that had a more captive clientele, as the generally poor condition of local roads discouraged frequent trips to city markets.²⁸

From 1892-94, ledgers kept by storekeeper Franklin G. Gaebler indexed the customer's names on the first page and next to their name listed the pages on which their specific activities could be found. Because he was renting from Herman Kreienkamp, Gaebler also entered his rent payment, the day paid and the amount every three months. A ledger kept by the Kreienkamps for 1898-99 lists daily transactions of goods sold and traded, their price and the patron's identification number. This number was used to cross-reference the patron's account described in another journal. Merchandise purchased in December 1898 included basic cooking and baking supplies, candies, fruit, and sardines. Personal items recorded in the ledger ranged from hairpins to shoes. A variety of cloth material such as muslin, gingham, chambray, sateen, and a more expensive "chasmire" (presumably cashmere) sold for 65-cents per yard. Coal oil sold for 15-cents per gallon.

The Kreienkamps also bartered with customers who had little cash to pay for merchandise, accepting produce such as eggs, butter, milk, cheese, livestock and in some cases, labor, in exchange for merchandise. When livestock was traded a freight fee was charged to cover transportation costs to market. The first entry in Edna Kreienkamp's diary (Herman's daughter), from January 1, 1910, relates a hauling accident when her father "upset" the wagon and lost a number of goods about a mile east of the store.

The 1898 ledger reveals that in a typical week, patrons brought in over 250 dozen eggs for trade. As there was little local outlet for this product (nearly all rural residents kept chickens), the Kreienkamps were forced to transport this "cash crop" to the city. The Kreienkamps maintained delivery wagons, and later a motor truck, to haul livestock and produce taken in trade. To take best advantage of these trips, the Kreienkamps returned with a load of city merchandise for their rural store. Receipts from 1912 for cleaning and hauling services apparently indicate an expansion of commercial activities.

Although subject to fluctuating conditions in distant markets, a rural store such as the Kreienkamp Store

²⁷ Atherton, op cit., p.74.

²⁸ Atherton, op cit., p. 88.

OMB Approval No. 1024-0018

United States Department of the Interior National Park Service

National Register of Historic Places Continuation Sheet

Section 8_Page 14

Kreienkamp Store St. Louis County, Missouri

could be at least a modestly profitable monopoly for the shopkeeper willing to put in long hours in the years before better roads, reliable automobiles and prepackaged products. But of greatest importance, rural general stores were hubs of activity, social as well as commercial, and anchors in the communities they served.

Elaboration/Architecture: The Kreienkamp Store is a well-preserved example of a 19th century general store with modest Greek Revival influences. The simple description of this building as an old general store is also a partial statement of its significance; such buildings are representative of a dwindling resource type in Missouri. The Kreienkamp Store follows Lewis E. Atherton's typology for the Southern country store in that it evolved over time from a one-story log building to its present configuration in order to meet the needs of the owners while serving the larger community and accommodating changes in marketing.²⁹ While the main block (with the Greek Revival features) dates from circa 1860, the two-story wing apparently was constructed after Herman Kreienkamp moved into the store with his family in about 1897. Over the years, and typically for a general store in a rural location, the Kreienkamp Store also served as a post office, stagecoach stop and community meeting place for Civil War veterans and other local groups. When display windows were installed between 1897 and 1915, this enabled food products and other merchandise to be viewed by travelers on nearby Melrose Road, perhaps tempting them to stop. For at least the past 85 years, however, the form of the Kreienkamp Store has been relatively unchanged.

The store's entrance has always been in the gabled end of the building, an identifying feature even before the installation of display windows. As Mayo noted, the country store's exterior was an important part of its image: "In many regions, and most certainly in the South, the store's façade was a square front, and this design became a badge of the trade much like a barber shop displaying a tri-colored pole of red, white, and blue." When the Kreienkamp Store's front gable is discounted, the storefront is very nearly square. Residents of the Melrose area certainly were well aware of the store's existence but when it came to attracting travelers in the years before display windows, the Kreienkamp Store probably benefited from this "badge of the trade" because no exterior signage is visible in historic photographs.

The Kreienkamp Store is a fine transitional example of balloon frame construction, in that the carpenter chose to rely on older methods for the wall's key components. The oak corner posts, let-in bracing, and log joists on the first floor are representative of traditional post-and-beam methods, while the remaining walls, second floor joists, and roof framing were done according to the principles of balloon-frame construction. Originating in Chicago in 1833, the balloon-frame system did not fully evolve until almost

²⁹ Atherton, op cit., p.65.

James M. Mayo, <u>The American Grocery Store</u>: <u>The Business Evolution of an Architectural Space</u> (Westport, Connecticut: Greenwood Press, 1993), p.65.

OMB Approval No. 1024-0018

United States Department of the Interior National Park Service

National Register of Historic Places Continuation Sheet

Section 8 Page 15

Krelenkamp Store St. Louis County, Missouri

1880.³¹ The store was built over an unusually tall and solid stone foundation. Although a somewhat different location would have allowed for a natural walk-out basement, the builder excavated a complete basement nearly nine feet tall. The most likely reason for this was that the resulting cool storage area could be used not only for produce but also as a wine cellar, as many acres of grapes were planted nearby and converted into wine in the late 1850s and early 1860s. The building's evolution was completed with construction of the wing, which replaced a log building in which the earliest Melrose store had been located.

While the Kreienkamp Store perhaps should not be described as a Greek Revival-style building, Greek Revival influences are obvious. McAlester and McAlester described six Greek Revival subtypes on the basis of their form and Greek Revival affinities, and the Kreienkamp Store is a modest vernacular example of the Gable Front and Wing subtype. The style is most evident in a historic view dating from between circa 1886 and 1890, at which time the entrance was topped with a multi-light transom and apparently had sidelights on only one half of the doorway, an uncommon variation. But other elements of the style are present today, most notably flattened triangular door and window openings and cornice returns in the building's three gabled ends, all suggesting pediments. The scrollwork balustrade on the upstairs porch is an appropriate Greek Revival type in Missouri, and window sashes with six-pane glazing have been commonly associated with the Greek Revival (as well as the Adam) style. The present turned porch supports are Victorian, but the original posts (seen in the historic view) were square with chamfered edges, a characteristic type on many vernacular examples in Missouri.

The interior plan of the Kreienkamp Store was shaped by the building's multiple functions as general store, post office, residence, meeting hall, and stagecoach stop. The main floor of the store portion consisted of one large room, as currently, which provided a sufficient amount of space for the store/post office/stagecoach stop functions. Shelves and counters were arranged along the sides and probably within the central area. Although the building is a private residence today, the main floor retains elements of its appearance at around the turn of the century including a ceiling of decorative pressed metal, original wainscoting and flooring; historic shelving is also present. Living quarters above the store meant that the Kreienkamps and earlier operators were never far from their work and so did not have to "man" the store continually, as an hour or more might elapse between customers. Household tasks as well as at least limited farm or gardening chores could be accomplished during business hours. A bell system, later converted to electricity, alerted the storekeeper that the front door had been opened. The Kreienkamp children slept in an attic room. The wing featured a public meeting hall and a polling place upstairs, while the first floor had various uses including storage. The basement was also suitable for the storage of produce.

³¹ Fred W. Peterson, Homes in the Heartland (Lawrence: University Press of Kansas, 1992), p.14.

³² Virginia and Lee McAlester, A Field Guide to American Houses (New York: Alfred A. Knopf, 1985), pp. 178-193.

OMB Approval No. 1024-0018

United States Department of the Interior National Park Service

National Register of Historic Places Continuation Sheet

Section _8_Page _16_

Krelenkamp Store St. Louis County, Missouri

Standing on its original site, the Kreienkamp Store is the least altered of five extant general stores established in St. Louis County between 1860 and 1918 that have been identified as significant examples of this property type. The others are the Hoppenberg-Fick Store (1866), Barlbort's General Merchandise Store (1895), the Kassebaum Building (1913) and Zierenberg Mercantile (1918). Each store's operation exhibits characteristics representative of general stores in 19th and early 20th century settlements. Of these, the Kassebaum and Zierenberg buildings are brick while Barlbort's and Hoppenberg-Fick are frame like the Kreienkamp Store. Located on main arteries in urban areas, Barlbort's, Kassebaum and Zierenberg all have modern additions. Barlbort's and Zierenberg are currently unoccupied and their futures are uncertain. Only Kreienkamp and Hoppenberg-Fick exist within relatively rural settings and continue to serve as single dwellings although, unfortunately, Hoppenberg-Fick appears threatened from nearby development and also has been more extensively altered the Kreienkamp Store. In addition to being the least altered of the five, the Kreienkamp Store also is unique for its long period of continuous use, functioning as a general store until 1978. Changes made to expand and improve its operation have maintained the property's historic character.

Both the Kreienkamp and Hoppenberg-Fick properties are located in Wildwood, a recently formed city in western St. Louis County. The former community of Melrose, along with various other small communities, was incorporated into the new city. Wildwood has adopted a historic preservation ordinance that, among other things, should be beneficial in connection with the adaptive reuse of commercial and other properties.

Although no longer operated as a general store, the Kreienkamp Store retains the ambiance of its period of significance and merits listing in the National Register of Historic Places. produce.

³³ The general stores were identified in surveys conducted in the 1980s by the St. Louis County Department of Parks & Recreation. Addresses of the other four stores are: Hoppenberg-Fick Store, Old Eatherton Road; Balbort's General Merchandise Store, 12204 Bellefountaine Road; Kassebaum Building, 5049 Lemay Ferry Road; and Zierenberg Mercantile, 14151 Olive Boulevard.

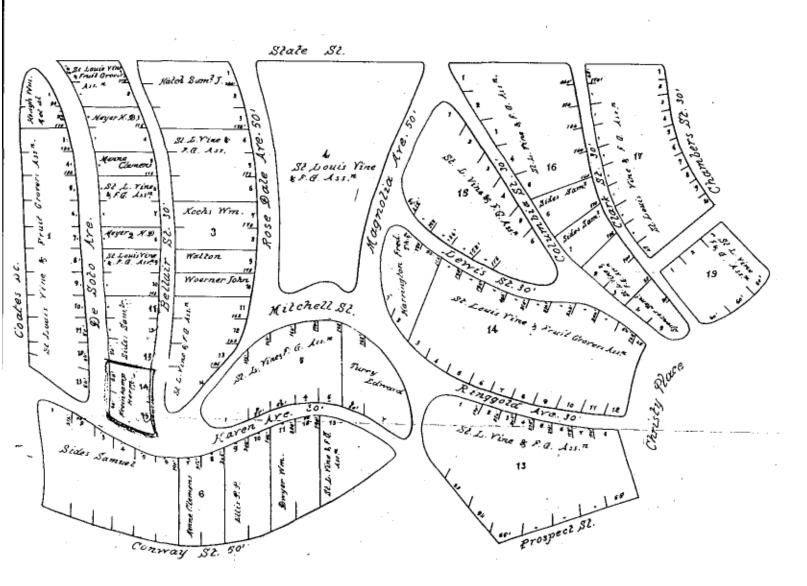
National Register of Historic Places Continuation Sheet

Section 8 Page 17

Kreienkamp Store St. Louis County, Missouri

Figure 4: Charles Haven's Plat of Melrose

103
CENTRAL MELROSE
Sec. 14 & T. 44 R. 3 E. La
by Chas: Kuren



Source: 1876 County of St. Louis Plat Book

National Register of Historic Places Continuation Sheet

Section 9 Page 18

Kreienkamp Store St. Louis County, Missouri

Bibliography

Atherton, Lewis. The Southern Country Store, 1800-1860. New York: Greenwood Press, 1968.

Gaebler, F. G. Melrose Store Ledger Book, 1891-1894. (Unpublished.)

Gottfried, H. and J. Jennings. <u>American Vernacular Design</u>, 1870-1940. Ames, Iowa: Iowa State University Press, 1985.

Kreienkamp, Edna. Personal Diary, 1910. (Unpublished.)

Kreienkamp, Herman. Melrose Store Ledger Book, 1897-98. (Unpublished.)

Mayo, James M. The American Grocery Store: The Business Evolution of an Architectural Space. Westport, Connecticut: Greenwood Press, 1993.

McAlester, Virginia and Lee. A Field Guide to American Houses. New York: Alfred A. Knopf, 1984.

Missouri State Gazetteer, 1876-77; 1881; 1883-84; 1885-86; 1889-90.

Peterson, Fred W. Homes in the Heartland. Lawrence: University Press of Kansas, 1992.

Reiner, Verna. "Country Stores: Year-Round Friendliness." Lafayette News, May 19, 1976.

"Rollin' Along." Ellisville Community Press, July 17, 1968.

Scharf, J. Thomas. History of St. Louis City and County. Philadelphia: Louis H. Everts, 1883.

Schulte, Robert G. Missouri Post Offices, 1804-1981, 1982.

U.S. Postal Records, National Archive Central Record Center, Kansas City, Missouri.

Watchman Advocate. History of St. Louis County. Clayton: Watchman Advocate, 1920.

Deeds:

Deed recorded in St. Louis County Book 28, page 244.

Deed recorded in St. Louis County Book 8, page 164.

Deed recorded in St. Louis City records, Book Y6, page 475.

Deed recorded in St. Louis City records, Book 496, page 487, and Book 498, page 48.

National Register of Historic Places Continuation Sheet

Section 9, 10 Page 19

Krelenkamp Store St. Louis County, Missouri

Deed recorded in St. Louis City records, Book 491, page 408, and Book 500, page 261.

General warranty deed recorded in St. Louis City records, Book 512, page 512.

Deed recorded in St. Louis County records, Book 8, page 579.

Quit claim deed and purchase of ground recorded in St. Louis County records, Book 88, page 236.

Interviews:

- Kreienkamp, Sophie. Wife of Herman Kreienkamp's nephew. Interviewed by Jim and Lynne Martin, September 18, 1988. Notes kept at Kreienkamp Store.
- Rankin, Dorothy Mae (Brommelsick). Granddaughter of Herman Kreienkamp. Interviewed by Jim and Lynne Martin, August 18, 1991. Notes kept at Kreienkamp Store.
- Kreienkamp, Ralph. Grandson of Herman Kreienkamp. Interviewed by Lynne Martin, June 3, 1992.
 Notes kept at Kreienkamp Store.
- Eatherton, Elinore. Granddaughter of C. Julius Hardt. Interviewed by Lynne Martin, April 12, 1997.
 Notes kept at Kreienkamp Store.

Geographical Data

Verbal Boundary Description

The boundary of the Kreienkamp Store is shown as the dotted line on accompanying Map No. 24Y, St. Louis County Department of Revenue, dated August 30, 1999. The roughly triangular shaped tract is in the north portion of Lot A (Parcel #0128), Big Tree Subdivision, St. Louis County, Missouri. Beginning at Point A, proceed approximately southeast for 443.71 feet along the right-of-way of Melrose Road to Point B, then continue approximately southwest for 16 feet along the eastern boundary of Lot A to Point C, then continue west 392 feet to the western boundary of Lot A to Point D, then continue north 211 feet along the western boundary of Lot A to the point of origin.

Boundary Justification

The described tract encompasses the historic site of the Kreienkamp Store as it appeared to travelers approaching from either direction on Melrose Road. South of the C-D line, Lot A contains properties that would be noncontributing.

National Register of Historic Places Continuation Sheet

Section 11 Page 20

Kreienkamp Store St. Louis County, Missouri

11. Form Prepared By

Jim and Lynne Martin (preliminary draft by Dawn Yvonne McMartin, 1990)

Wildwood Historical Society, Lynne Martin, President

19160 Melrose Road

Wildwood, Missouri 63038

Date: January 9, 2000

Telephone: 636/458-3306

Original preparer(s)

2. Roger Maserang

Historian

Department of Natural Resources

Historic Preservation Program

P.O. Box 176

Jefferson City, Missouri 65102

Date: March 9, 2000

Telephone: 573/522-4641

Editor and revisions

National Register of Historic Places Continuation Sheet

Section Photographs Page 21

Kreienkamp Store St. Louis County, Missouri

Photographs

The following information is the same for all photographs except as noted:

Kreienkamp Store

Wildwood, St. Louis County, Missouri

Photographer: Lynne Martin (1-3); Esley Hamilton (4); Edna Kreienkamp (5-6); Unknown (7); M. W.

Keller (8)

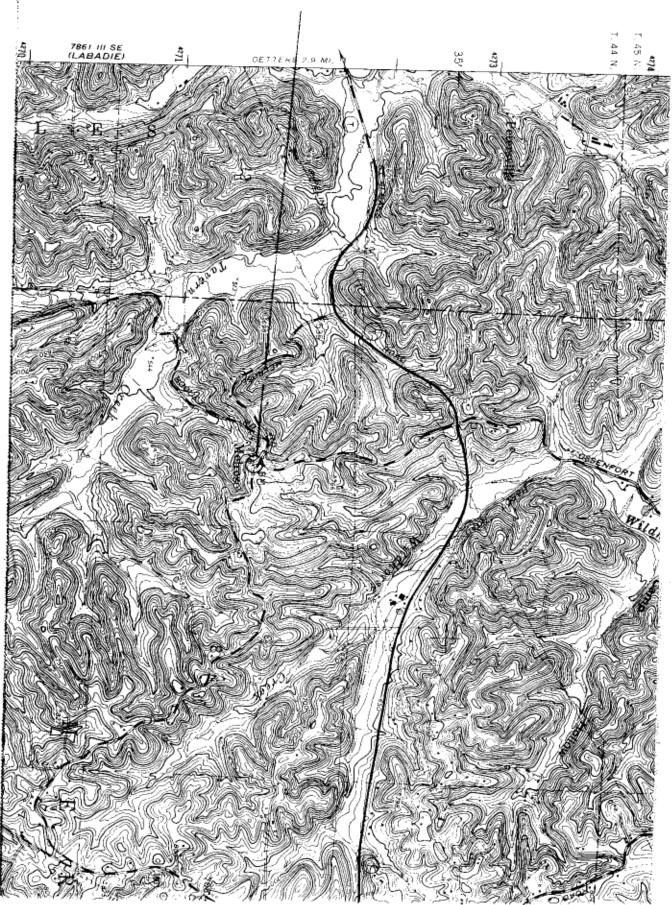
Date: January 2000 (1-3); March 1988 (4); circa 1915 (5-6); circa 1897 (7); circa 1886-1890 (8)

Location of Negatives: 19160 Melrose Road, Wildwood, Missouri

Description of Photographs:

- 1. Southeast and northeast facades, facing southwest across Melrose Road.
- 2. Northeast and northwest facades, facing southeast across Melrose Road.
- 3. Southwest façade, facing northeast.
- 4. Southeast and northeast facades, facing southwest across Melrose Road.
- 5. Historic view of northeast façade, facing southwest.
- 6. Historic view of southeast façade, looking approximately west along unpaved Melrose Road.
- 7. Historic view of southeast and northeast facades, facing southwest.
- Historic view of northeast façade, facing southwest.

Kreierkonn Tare
1910 Tro Fina
Wildrood vicinity, St. Louis Co., MO
UTIL Hillerence
5-698560E, 4271540N




















ROLL OF MEMBERS. Post, No. 18

Post, No. /5

Department of

GRAND ARMY OF THE REPUBLIC.

RULES AND REGULATIONS CERTIFICATE.

We, the subscribers, comrades of Neclect Ot Locais Coainty

Operatment of Mussouri Grand Army of the Republic, do hereby subscribe to the Rules and Regulations for the government of the Grand Army of the Republic as revised by the National Encampment, Buston, Mass., May 11 and 12, 1871, and to any revisions or alterations that may hereafter be legally adopted in accordance with the provisions of the present Rules and Regulations, also, to such rules and regulations or By-Laws as have been, or may hereafter, be legally adopted by

Post, No. 152 of McLrosco.

Department of Missouri Grand Army of the Republic, for their government.

No.	SIGNATURE.	RESIDENCE.	Date of Muster.	
1	**		man	-
2 3	Abuhael Bouquet	Helpse TO Melrose Mb	i arz 8	E
567				
8	Herman Targer	Molrore	,,	8
10 11 12		•		
	D Borrene			
15 16 17 18	Honogan Finker Gustow Garrier Westownener	•		
19 20				
21	J. W. Borthold. Smition Bruiefige	Welisse		
23 24 25	Lorenzo Redencar	Hoy Creek	(2)	grad.
26 27				

Date of Muster.

No.	SIGNATURE.	RESIDENCE.
28	Fre Serie ho Movej	`
29		
30		
31.	•	
32	March Of Yel D	02/1 00
33	Mary Marinas	Hilpe J.O.
34	Charles Mueller	Fox. Ench To Off.
36		//
137		
38.		
39	Louis Graver	Melnoon Mo.
210	Louis Grauer	
41		
. 42	-	
. 4.3		
44		
45		
47	•	
48		•
49		
50	14 (6 31)	
31	Chilory Deitelmenn	
52	Anjust Wiedness Tulius Pohlig	
53/1 80:	Vilues Sohling	° Kinga
1	Jan 22 Governa	L. Creng.

No.	SIGNATURE.	RESIDENCE.	Date of Muster.
34	W. Kifeineg:	Hollow P. O	Oct 27
315°	Fred. Rosenbaum	Hollow P. O	Nov 29
56	Frank Buschmann		May 25 1890
57	beharles Schweddig		May : 54 1890
58	etagisk Storernogel.		Jame 29# 1890
59	Charles Tile	2.2	Jugart 3/2 1840
60	Joseph Myine	Shollow The a	ig 3/=1/890
61	Gohn Shog	//	Jug. 312 1890
62	Martin Klumpe		Von 30 1890
63	Touceann & Essendart	to the contract of the contrac	Nov 30 1890
64	Georgo Menneberg	Allenton Missouri	'
65	Havier Barnan	111 0	Jan 25 1891
66			A 254/891
61	Fried Weymann		Dei 264 1891
60	William RetKer	0	Carch 27 1892
~ 6			lay 29 1892
	George Higher	Ellisville M	~ 17 4 18 a 9
7 9	Henry alt	Oakfieladid Fth 20.13	
7:3	Thenny Outling	Buter Franklin Go.	
74	Henry Getters Fireverith Wengler.	Allen tun, St James Ga Mi	Feb 24 1893
75	Ju Die Gowle	Oak field Franklin	
06	1/b (1 //4 +	Bonhoman St Louis &	Co. May 27. 189
85	John Weher	Glynove 3 - 1	- Jun ZH. 18B
86	John Weber	Ellime (CFO HE)	2019
87	\star ,		
	Mr. Convery	Don. a	

No.	SIGNATURE.	RESIDENCE.	Date of Muster.
590	HO MANY WINDS	Orr sile If Sout	e Cal Ly
9/	Migret fletter	Je flenow 2110.	Died May 21.
<i>9</i> 2.	Ovan Johner	Capfield 2710	26.0
93	Engener Blooms	Theorem Mila	Jan Sty
95	John Bato	Honor "	July 25 19
¥	v :		,

N 94	SIGNATURE.	RESIDENCE.	Date of Muster.		
			•		
	Escan Scheen	Oakfild 2010	1910 June 26		
		Tavelor larech 9110	nu 31 1911		
		Glisson "	July 25 1909		
			/ //		
			-		
		•	•		

THE LINCOLN FARM ASSOCIATION

Organized for the purpose of developing the Lincoln Birthplace Farm into a National Park

JOSEPH W. FOLK President

CLARENCE H. MACKAY Treasurer

RICHARD L. IONES

Chairman of the Executive Committee

ROBERT J. COLLIER - FREDERICK E. PIERCE Assistant Treasurer and

BOARD OF TRUSTEES

HORACE PORTER WILLIAM H. TAFT JOSEPH H. CHOATE AUGUST BELMONT HENRY WATTERSON JENKIN LLOYD JONES SAMUEL L. CLEMENS CARDINAL GIBBONS WILLIAM JENNINGS BRYAN EDWARD M. SHEPARD CHARLES E. HUGHES CHARLES A. TOWNE THOMAS HASTINGS SAMUEL GOMPERS NORMAN HAPGOOD OSCAR S. STRAUS IDAM. TARBELL WILLIAM TRAVERS JEROME AUGUSTUS E. WILLSON ALBERT SHAW CHARLES E. MINER LYMAN I. GAGE

74 BROADWAY, NEW YORK

February 9th, 1910.

Certificate # 75386 Amount \$ 5.00

Mr. F. W. Stines. Centaur, Ho.

Dear Sir: -

It is a pleasure to send you, as one of the creators of the Lincoln Birthplace Memorial the enclosed report, and picture of the building, whose cornerstone was laid February 12th, 1909, by President Roosevelt, and which is now practically completed. The funds contributed by the 130,000 members have been just about sufficient to defray the cost -- approximately \$120,000 for the building, landscape work, etc.

A bill was introduced in Congress, unanimously passed by the Senate, and favorably reported to the House, to appropriate \$50,000 which would have provided an adequate maintenance fund. Through the determined opposition of Speaker Cannon this bill was not allowed to come to a vote.

Regretting the conditions that make it possible for one man thus to block a measure which must be so generally approved by the people, your Executive Committee must nevertheless undertake at once to secure this maintenance fund in some other way.

Many of our members who have received the report have duplicated their former contribution. I hesitate to ask -- even to suggest -- that you do this; yet if your love of Lincoln inclines you to honor the anniversary of his birth as they have done, it will be sincerely appreciated. The members of your Committee will do their part willingly. In any case, will you please write us acknowledging receipt of this report!

Yours very truly.

Chairman of the Executive Committee.

RJC/P Enclosure



ERON GARRETT ST NO. 115 G. A. R. L JUNGTION, MO.









